Rhonda G. Evans Solicitor 48A Rosebank Road Avondale AUCKLAND 1026



**Applicant** Rhonda G. Evans Solicitor

**LIM address** 2/60 Titoki Street Te Atatu Peninsula

Application number 8270206641

Customer Reference 11274 - Robinson

Date issued 24-Jan-2020

**Legal Description** FLAT 2 DP 129331, 1/2 SH LOT 45 DP 44012

Certificates of title NA75D/547

#### Disclaimer

This Land Information Memorandum (LIM) has been prepared for the applicant for the purpose of section 44A of the Local Government Official Information and Meetings Act 1987.

The LIM includes information which:

- Must be included pursuant to section 44A of the Local Government Official Information and Meetings Act 1987
- · Council at its discretion considers should be included because it relates to land
- · Is considered to be relevant and reliable

This LIM does not include other information:

- · Held by council that is not required to be included
- · Relating to the land which is unknown to the council
- · Held by other organisations which also hold land information

Council has not carried out an inspection of the land and/or buildings for the purpose of preparing this LIM. Council records may not show illegal or unauthorised building or works on the land.

The applicant is solely responsible for ensuring that the land or any building on the land is suitable for a particular purpose and for sourcing other information held by the council or other bodies. In addition, the applicant should check the Certificate of Title as it might also contain obligations relating to the land.

The text and attachments of this document should be considered together.

This Land Information Memorandum is valid as at the date of issue only.

## s44A(2)(a) Information identifying any special feature or characteristics of the land

This information should not be regarded as a full analysis of the site features of this land, as there may be features that the Council is unaware of. The applicant is solely responsible for ensuring that the land is suitable for a particular purpose including development.

#### **Site Contamination**

No land contamination data are available in Council's regulatory records.

#### Wind Zones

Wind Zone(s) for this property: High wind speed of 44 m/s

The wind zones are based on wind speed data specific to all building sites as outlined in NZS 3604:2011. Other factors such as topographic classes, site exposure and ground roughness determine the actual wind bracing demands and bracing elements required for the building.

For further information refer to NZS 3604:2011 Section 5 — Bracing Design

#### Soil Issues

The Auckland Council is not aware of any soil issues in relation to this land. If any soil information/reports have been prepared in relation to this property, they will be available for viewing at an Auckland Council Service Centre or via the property file product services.

#### **Flooding**

This statement entitled "Flooding" appears on all LIMs.

Known flooding information is displayed on the map attached to this LIM entitled "Special Land Features – Natural Hazards - Flooding".

The information shown in the "Special Land Features - Natural Hazards - Flooding" map is also shown on the Auckland Council online map viewer (Geomaps), at <a href="https://www.aucklandcouncil.govt.nz">www.aucklandcouncil.govt.nz</a>, which is updated from time to time.

Any proposed development may require a flooding assessment to be provided by the applicant.

The absence of flooding on the "Special Land Features - Natural Hazards - Flooding" map does not exclude the possibility of the site flooding, particularly from Overland Flow Paths which may be on other properties.

#### **Overland Flow Path**

This site (property parcel) spatially intersects with one or more Overland Flow Paths, as displayed on the map attached to this LIM entitled "Special Land Features – Natural Hazards - Flooding".

Overland Flow Paths are lines representing the predicted route of overland flow, based on analysis of a Digital Terrain Model (derived from aerial laser survey). Overland Flow Paths do not show the width or extent of flow.

Overland Flow Paths are based solely on the terrain and are indicative only.

Overland Flow Paths may flood depending on the amount of rain.

The Auckland Unitary Plan contains policies and rules relating to development and/or works within or adjacent to Overland Flow Paths.

Note: The terms "Flow Path" and "Flowpath" are used interchangeably.

#### **Exposure Zones**

New Zealand Standard 3604:2011E classifies all properties in New Zealand into zones based on environmental features including wind, earthquake, snow load and exposure. These zones are relevant to building requirements, such as strength of buildings, materials that should be used and maintenance. All building sites are classified as being in Exposure Zones Extreme Sea Spray, B, C, or D, depending on the severity of exposure to wind driven salt.

This property is classified as: Unknown or Unassessed Corrosion Zone

Unknown or unassessed - No known information is available relating to these sites. Recommended that specific sites and/or product designed and to consult suppliers information for specific durability requirements.

## s44A(2)(b) Information on private and public stormwater and sewerage drains

Information on private and public stormwater and sewerage drains is shown on the <u>underground services</u> <u>map</u> attached.

Note: Private drainage is the responsibility of the land owner up to and including the point of connection to the public sewer or drain.

# s44(2)(ba) Information notified to Council by a drinking water supplier under Section 69ZH of the Health Act 1956

Prospective purchasers should be aware of other drinking water systems connected to this property. There may also be private drinking water supply systems such as rainwater tanks or private water bores. You are advised to clarify the drinking water supply with the current landowner.

No Information has been notified to Council.

## s44A(2)(bb) Information Council holds regarding drinking water supply to the land

For metered water information, please contact **Watercare (09) 442 2222** for services provided to this property.

## s44A(2)(c) Information relating to any rates owing in relation to the land

**Billing Number/ Rate Account:** 

12341857035

Rates levied for the Year 2019/2020:

\$1,914.34

Total rates to clear for the current year (including any arrears):

\$743.48

The rates figures are provided as at 8 a.m. 24/01/2020. It is strongly advised these are not used for

### **Retrofit Your Home Programme**

The Retrofit Your Home programme provides financial assistance, advice and information to householders wanting to create an improved home environment.

The scheme contributes to the achievement of the Air Quality National Environmental Standards encouraging the installation of clean heat and insulation in homes as well as supporting access to central government grants and subsidies. The programme offers homeowners a retrofit plan for their homes and financial assistance up to \$5000 repaid through a targeted rate.

Auckland Council (09) 890 7898 if you require further information



mretrofit@aucklandcouncil.govt.nz

s44A(2)(d) Consents, Certificates, Notices, Orders or Requisitions affecting the land or any buildings on the land(da) the information required to be provided to a territorial authority under section 362T(2) of the Building Act 2004:s44A and (2)(e) Information concerning any Certificate issued by a Building Certifier pursuant to the Building Act 1991 or the Building Act 2004

Note: if the land is part of a cross lease title or unit title, consents and permits for the other flats or units may be included in this LIM. If the land has been subdivided there may be consents and permits included that relate to the original property.

It is recommended that the full property file is viewed and compared with the actual building and activities on the land to identify any illegal or unauthorised building works or activities.

#### Financial / development contributions

Financial and development contributions are relevant for recently subdivided land, vacant lots, new residential unit(s) or where there is further development of a site. If any financial or development contribution has not been paid, Council can recover outstanding amount(s) from a subsequent owner of the land.

Please note that financial contributions and development contributions may be paid in land, cash or a combination of these. The form of payment of contributions may be subject to negotiation but final discretion remains with the Council.

#### **Resource Management**

#### **Planning**

There are **NO** Planning resource consents recorded.

#### **Subdivisions**

There are NO Subdivision resource consents recorded.

#### **Engineering Approvals**

There are **NO** Engineering approvals recorded.

If there are any conditions, then only that portion of the consent will be included in the attachments section.

The applicant should satisfy themselves as to whether all conditions of resource consents for this property have been met.

#### **Further Information**

The Council may hold additional information for this property, for example concerning resource consents for discharges to air, land or water issued by the former Auckland Regional Council prior to 1 November 2010. If you would like Auckland Council to search for this type of information, please contact us.

## **Building**

#### 2/60 Titoki Street Te Atatu Peninsula

Application No.	Description	Issue Date	Status
BPM-1988-2196	Flat (Unit 2)	31/12/1988	Issued (See Note 1)

#### 1/60 Titoki Street Te Atatu Peninsula

Application No.	Description	Issue Date	Status
BPM-1955-2918	Dwelling	19/12/1955	Issued (See Note 1)
BPM-1956-4338	Garage	31/12/1956	Issued (See Note 1)
BPM-1958-7349	Closing in terrace	31/03/1958	Issued (See Note 1)
BPM-1960-15319	Tool shed	31/12/1960	Issued (See Note 1)
BPM-1978-8874	Room	31/12/1978	Issued (See Note 1)
BPM-1987-34023	Carport	31/12/1987	Issued (See Note 1)
BPM-1988-2199	Heater	15/06/1988	Issued (See Note 1)

Note	Description
1	Permit issued prior to the Building Act 1991 taking effect. Code Compliance Certificates (CCC) were not required.

Please note that prior to the Building Act 1991; Councils were not required to maintain full records of building consents [etc] issued under the Building Act. While Auckland Council has always endeavoured to maintain full records of pre-Building Act 1991 matters, not all records for this period have survived and in other cases where building work is documented, information may be incomplete. Council does not accept responsibility for any omission.

It is recommended that the Council property file is viewed and compared with the actual building and

activities on site to identify any illegal or unauthorised building works or activities.

### **Compliance Schedules (Building Warrant of Fitness)**

The Council has no record of a Compliance Schedule for this property/building.

If it is evident that any specified systems such as lifts or commercial fire alarms are present in the building, the owner must ensure there is a current compliance schedule or building warrant of fitness.

### **Swimming/Spa Pool Barriers**

The Council has no record of a swimming pool or spa pool being registered on this property. Swimming pools and spa pools must have a barrier that complies with the Building Act 2004.

Pool barrier information is available for viewing at http://www.aucklandcouncil.govt.nz

#### Licences

There are NO current licences recorded

s44A(2)(ea) Information notified under Section 124 of the Weathertight Homes Resolution Services Act 2006

The Council has not been notified of any information under Section 124 of the Weathertight Homes Resolution Services Act 2006 relating to this property.

s44A (2)(f) Information relating to the use to which the land may be put and any conditions attached to that use

Purchasers or those intending to develop the land should satisfy themselves that the land is suitable for any intended use or future development proposal. In addition to any site specific limitations recorded below, general restrictions that apply across the region may be relevant to any development proposals on this property.

### Auckland Unitary Plan - Operative in Part (AUP:OP)

The Auckland Unitary Plan - Operative in part(AUP:OP) applies to this property and should be carefully reviewed and considered, as it may have implications for how this property can be developed and/or used. Those parts of the Auckland Unitary Plan that are operative replace the corresponding parts of legacy regional and district plans. However, certain parts of the AUP:OP are the subject of appeals and have not become operative. If a property is subject to an appeal this will be identified on the attached Unitary Plan Property Summary Report. Where this is the case, both the Auckland Unitary Plan Decisions version and the legacy regional and district plans will need to be considered.

The AUP:OP zones, controls, overlays, precincts, and designations that apply to this property are set out in the Property Summary Report, which is attached to this memorandum.

The AUP:OP can be viewed here: https://www.aucklandcouncil.govt.nz/unitaryplan

The legacy regional and district plans can be viewed here:

https://www.aucklandcouncil.govt.nz/districtplans https://www.aucklandcouncil.govt.nz/regionalplans

The appeals to the AUP:OP can be viewed here: <a href="https://www.aucklandcouncil.govt.nz/unitaryplanappeals">https://www.aucklandcouncil.govt.nz/unitaryplanappeals</a>

### Auckland Council District Plan - Hauraki Gulf Islands Section (Operative 2013) (DP:HGI)

While the regional provisions in the AUP:OP apply to the Hauraki Gulf Islands, and are set out in the Property Summary Report attached to this memorandum, the AUP:OP does not contain any district provisions for the Hauraki Gulf Islands. If the Property Summary Report attached to this memorandum lists its zone as "Hauraki Gulf Islands", the district provisions that apply are in the Auckland Council District Plan Hauraki Gulf Islands Section (Operative 2013) (**DP:HGI**).

The relevant maps of the DP:HGI are attached to this memorandum, if applicable. The text of the DP:HGI can be found here:

https://www.aucklandcouncil.govt.nz/haurakigulfislands

## Plan Changes and Notices of Requirement

Changes to the AUP:OP and DP:HGI may be proposed from time to time. These proposed plan changes may relate to either the maps or the text of those plans. Any proposed changes to the AUP:OP relevant to this property will be listed as a modification in the Property Summary Report attached to this memorandum. However, proposed changes to the DP:HGI will not appear on the Property Summary report. That information can be found on the Auckland Council website.

Please refer to the AUP:OP for information on any proposed Plan Changes or see the Auckland Council modifications website at:

https://www.aucklandcouncil.govt.nz/unitaryplanmodifications

Information relating to any proposed Plan Changes to DP:HGI can be found here: <a href="https://www.aucklandcouncil.govt.nz/haurakigulfislands">https://www.aucklandcouncil.govt.nz/haurakigulfislands</a>

From time to time a requiring authority, such as a Ministry of the Crown or a council controlled organisation, may notify Auckland Council that they require certain land to be designated for a certain purpose. If this property is the subject of such a notice of requirement, that notice may have implications for how this property can be developed or used from the date it is received by Council.

If this property is not on the Hauraki Gulf Islands, any notices of requirement applicable will be listed as a modification in the Property Summary Report attached to this memorandum.

If this property is on the Hauraki Gulf Islands, any notice of requirement will be available on the Auckland Council Website.

Information on all current notices of requirement can be found on the modifications page here: <a href="https://www.aucklandcouncil.govt.nz/unitaryplanmodifications">https://www.aucklandcouncil.govt.nz/unitaryplanmodifications</a>

Copies of the appeals to the Auckland Unitary Plan can be viewed online at: <a href="https://www.aucklandcouncil.govt.nz/unitaryplanappeals">https://www.aucklandcouncil.govt.nz/unitaryplanappeals</a>

## Information concerning Caveat, Bond, Encumbrance, Consent Notice and Covenant

For any information concerning Caveats, Bonds, Encumbrances, Consent Notices or Covenants, please

refer to the Certificate of Title for this property.

s44A(2)(g) Information regarding the land which has been notified to Council by another statutory organisation

No information has been notified to Council.

s44A(2)(h) Information regarding the land which has been notified to Council by any network utility operator pursuant to the Building Act 1991 or Building Act 2004

Underground Services and District Plan maps are attached.

Please note: Height restrictions apply where overhead power lines cross the site. Works near water services utilities may require approval. Works near high-pressure Gas, Oil or LPG pipelines create risk of damage and must first be approved. Please contact the relevant Utility provider in your area for further information.

Any escape of gas or liquid from the pipelines is potentially dangerous and requires immediate action as soon as discovered (Dial 111 and ask for the Fire Service).

#### **Attachments**

As the placement of the building/s on the attached maps is based on aerial photography we cannot guarantee the accuracy. A formal survey will indicate the exact location of the boundaries.

- · Auckland Unitary Plan Property Summary Report
- · Auckland Unitary Plan Operative in part Maps and Map Legend
- · Auckland Council District Plan Hauraki Gulf Islands Section (if applicable)
- · Underground Services & Utilities Map and Map Legend
- Special Land Features Map and Map Legend

Please note Map Legends have been created for use across the region and may contain features which were not captured by the previous legacy Councils; therefore the information may not be available for these maps. Please contact the Resource Management Planning Team in your area for further information on any features which may or may not appear on your map.

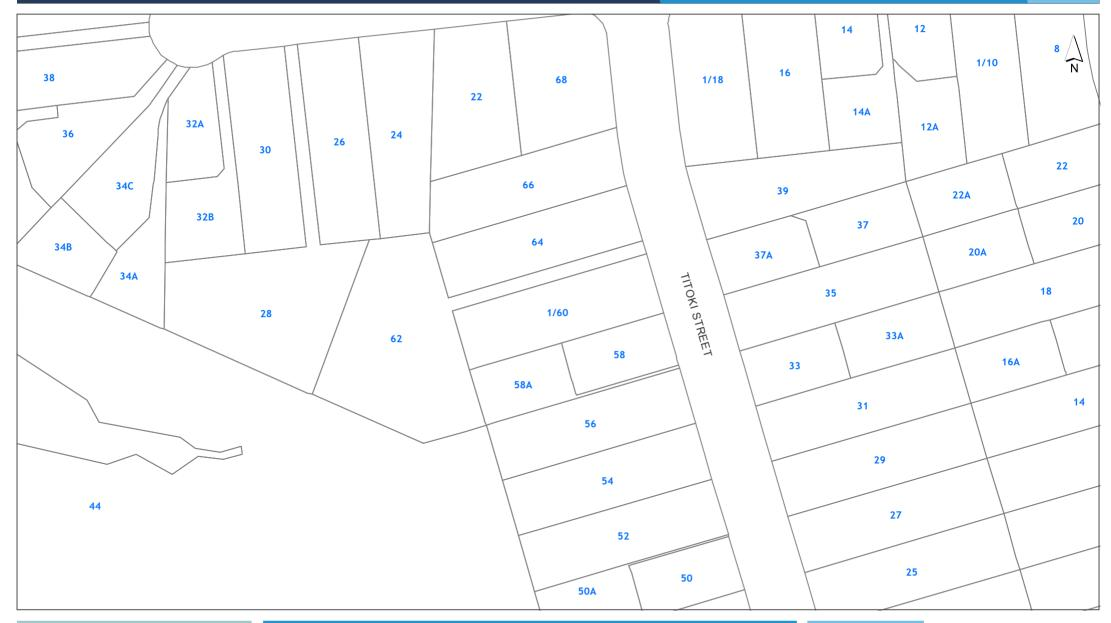
· As Built Drainage Plan : BPM-1988-2196

Private bag 92300, Victoria Street Auckland 1142 09 301 0101 www.aucklandcouncil.govt.nz



## Auckland Unitary Plan Operative in part (15th November 2016) Property Summary Report

Address
2/60 Titoki Street Te Atatu Peninsula
Lord Description
Legal Description
LOT 45 DP 44012 1/2 SH BG FLAT 2 DP 129331
Appeals
Modifications
Zones
Residential - Mixed Housing Urban Zone
Precinct
Controls
Controls: Macroinvertebrate Community Index - Urban
Overlays
Designations




This map/plan is illustrative only and all information should be independently verified on site before taking any action. Copyright Auckland Council. Land Parcel Boundary information from LINZ (Crown Copyright Reserved). Whilst due care has been taken, Auckland Council gives no warranty as to the accuracy and plan completeness of any information on this map/plan and accepts no liability for any error, omission or use of the information. Height datum: Auckland 1946.

**Built Environment** 

2/60 Titoki Street Te Atatu Peninsula


LOT 45 DP 44012 1/2 SH BG FLAT 2 DP 129331



Scale @ A4 = 1:1,000

**Date Printed:** 24/01/2020





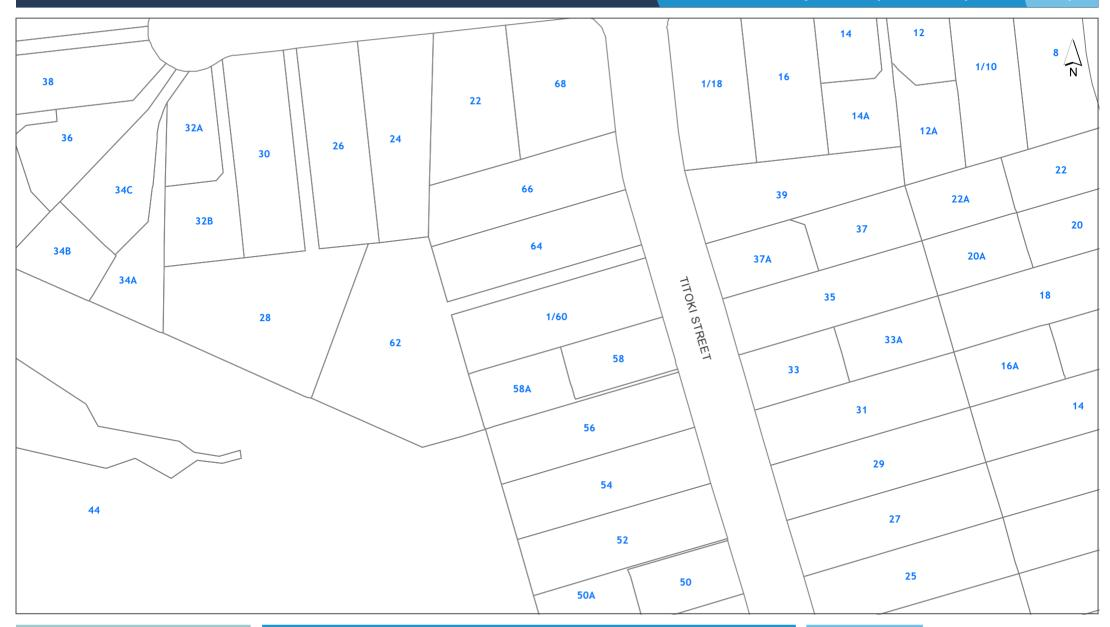
This map/plan is illustrative only and all information should be independently verified on site before taking any action. Copyright Auckland Council. Land Parcel Boundary information from LINZ (Crown Copyright Reserved). Whilst due care has been taken, Auckland Council gives no warranty as to the accuracy and plan completeness of any information on this map/plan and accepts no liability for any error, omission or use of the information. Height datum: Auckland 1946.

#### Controls

2/60 Titoki Street Te Atatu Peninsula







This map/plan is illustrative only and all information should be independently verified on site before taking any action. Copyright Auckland Council. Land Parcel Boundary information from LINZ (Crown Copyright Reserved). Whilst due care has been taken, Auckland Council gives no warranty as to the accuracy and plan completeness of any information on this map/plan and accepts no lability for any error, omission or use of the information. Height datum: Auckland 1946.

Designations

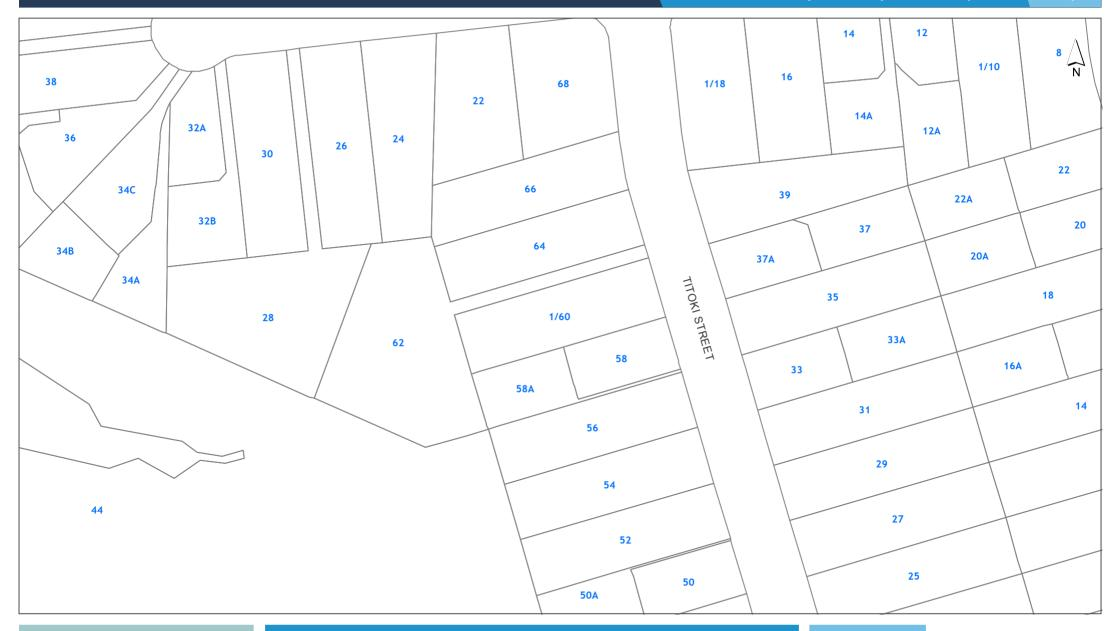
2/60 Titoki Street Te Atatu Peninsula

LOT 45 DP 44012 1/2 SH BG FLAT 2 DP 129331



**Date Printed:** 24/01/2020





This map/plan is illustrative only and all information should be independently verified on site before taking any action. Copyright Auckland Council. Land Parcel Boundary information from LINZ (Crown Copyright Reserved). Whilst due care has been taken, Auckland Council gives no warranty as to the accuracy and plan completeness of any information on this map/plan and accepts no lability for any error, omission or use of the information. Height datum: Auckland 1946.

Historic Heritage and Special Character 2/60 Titoki Street Te Atatu Peninsula

LOT 45 DP 44012 1/2 SH BG FLAT 2 DP 129331



**Date Printed:** 

24/01/2020





This map/plan is illustrative only and all information should be in dependently verified on site before taking any action. Copyright Auckland Council. Land Parcel Boundary information from LINZ (Crown Copyright Reserved). Whilst due care has been taken, Auckland Council gives no warranty as to the accuracy and plan completeness of any information on this map/plan and accepts no liability for any error, omission or use of the information. Height datum: Auckland 1946.

Infrastructure

2/60 Titoki Street Te Atatu Peninsula

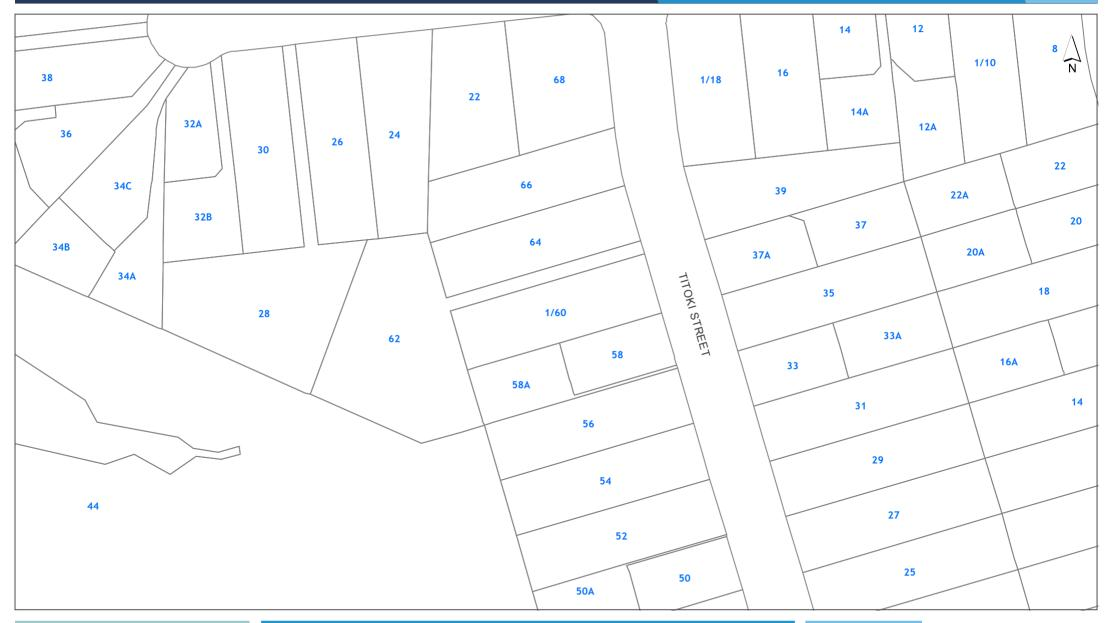
LOT 45 DP 44012 1/2 SH BG FLAT 2 DP 129331



Scale @ A4 = 1:1,000

**Date Printed:** 24/01/2020





This map/plan is illustrative only and all information should be independently verified on site before taking any action. Copyright Auckland Council. Land Parcel Boundary information from LINZ (Crown Copyright Reserved). Whilst due care has been taken, Auckland Council gives no warranty as to the accuracy and plan completeness of any information on this map/plan and accepts no lability for any error, omission or use of the information. Height datum: Auckland 1946.

Mana Whenua

2/60 Titoki Street Te Atatu Peninsula

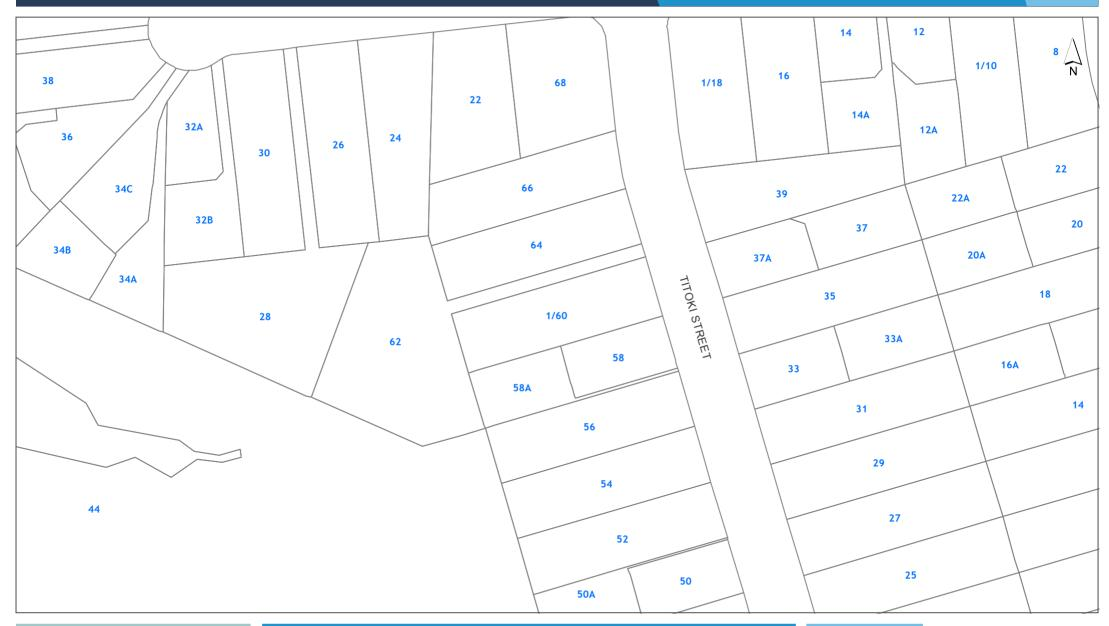
LOT 45 DP 44012 1/2 SH BG FLAT 2 DP 129331



Scale @ A4 = 1:1,000

**Date Printed:** 24/01/2020





This map/plan is illustrative only and all information should be independently verified on site before taking any action. Copyright Auckland Council. Land Parcel Boundary information from LINZ (Crown Copyright Reserved). Whilst due care has been taken, Auckland Council gives no warranty as to the accuracy and plan completeness of any information on this map/plan and accepts no lability for any error, omission or use of the information. Height datum: Auckland 1946.

Natural Heritage

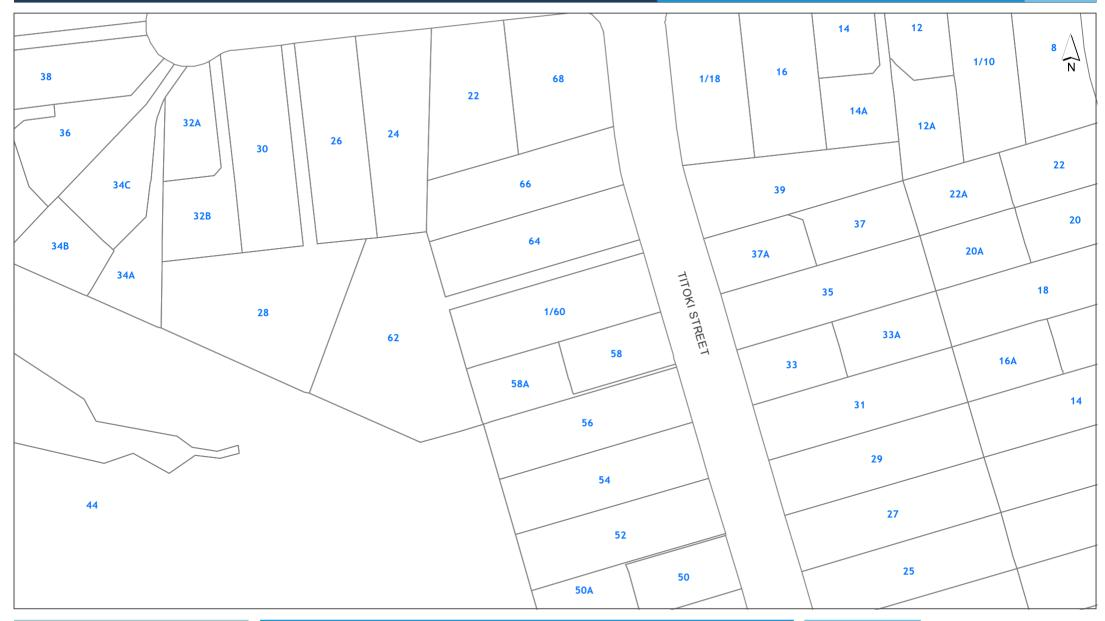
2/60 Titoki Street Te Atatu Peninsula

LOT 45 DP 44012 1/2 SH BG FLAT 2 DP 129331



24/01/2020






This map/plan is illustrative only and all information should be independently verified on site before taking any action. Copyright Auckland Council. Land Parcel Boundary information from LINZ (Crown Copyright Reserved). Whilst due care has been taken, Auckland Council gives no warranty as to the accuracy and plan completeness of any information on this map/plan and accepts no lability for any error, omission or use of the information. Height datum: Auckland 1946.

**Natural Resources** 

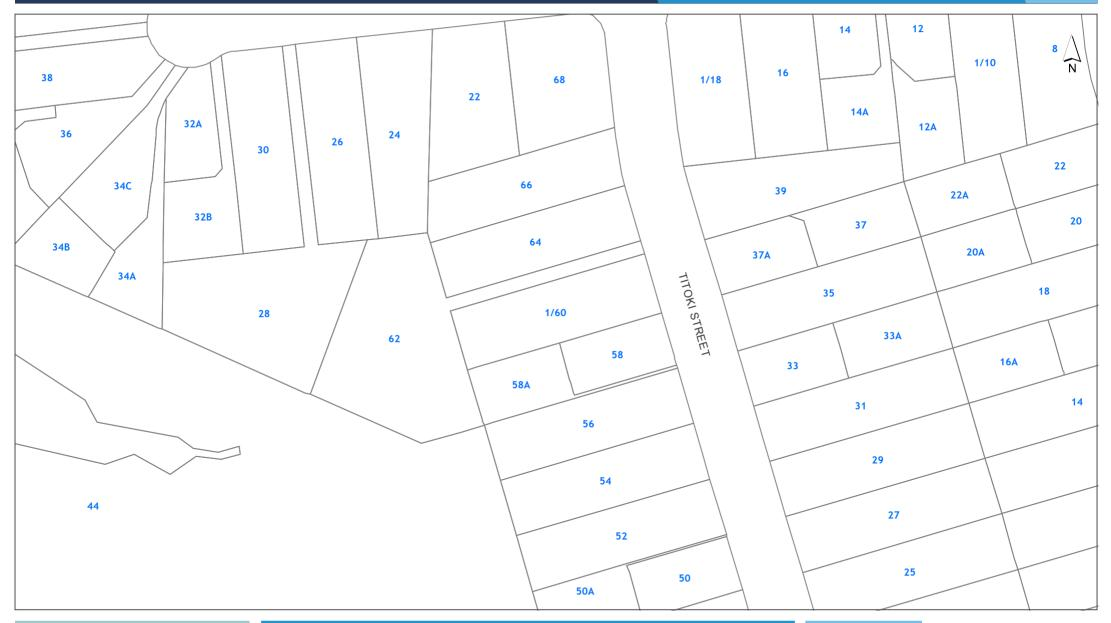
2/60 Titoki Street Te Atatu Peninsula

LOT 45 DP 44012 1/2 SH BG FLAT 2 DP 129331



**Date Printed:** 24/01/2020





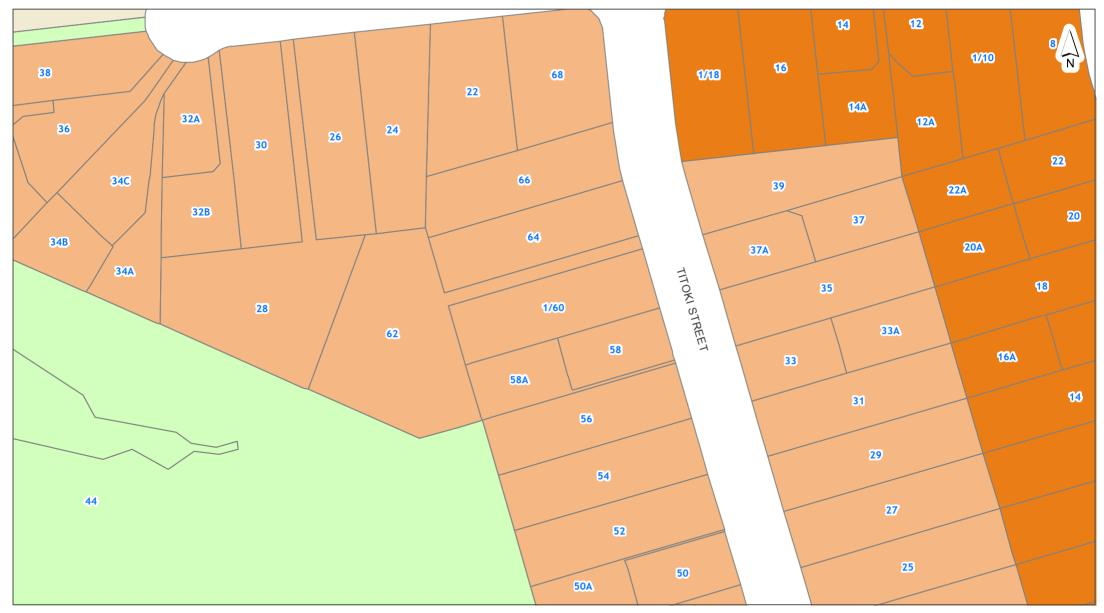
This map/plan is illustrative only and all information should be independently verified on site before taking any action. Copyright Auckland Council. Land Parcel Boundary information from LINZ (Crown Copyright Reserved). Whilst due care has been taken, Auckland Council gives no warranty as to the accuracy and plan completeness of any information on this map/plan and accepts no lability for any error, omission or use of the information. Height datum: Auckland 1946.

#### **Precincts**

2/60 Titoki Street Te Atatu Peninsula







This map/plan is illustrative only and all information should be independently verified on site before taking any action. Copyright Auckland Council. Land Parcel Boundary information from LINZ (Crown Copyright Reserved). Whilst due care has been taken, Auckland Council gives no warranty as to the accuracy and plan completeness of any information on this map/plan and accepts no liability for any error, omission or use of the information. Height datum: Auckland 1946.

Zones and Rural Urban Boundary 2/60 Titoki Street Te Atatu Peninsula





## Auckland Unitary Plan Operative in part 15th November 2016 - LEGEND



Date: 15/07/2019

## **NOTATIONS**

#### **Appeals**

Properties affected by Appeals seeking change to zones or management layers

Properties affected by Appeals seeking reinstatement of management layers

#### **Proposed Plan Modifications**

Notice of Requirements
Plan Changes

## **Tagging of Provisions:**

[i] = Information only

[rp] = Regional Plan

[rcp] = Regional Coastal Plan

[rps] = Regional Policy Statement

[dp] = District Plan (only noted when dual provisions apply)

## ZONING

#### Residential

Residential - Large Lot Zone

Residential - Rural and Coastal Settlement Zone

Residential - Single House Zone

Residential - Mixed Housing Suburban Zone

Residential - Mixed Housing Urban Zone

Residential - Terrace Housing and Apartment Buildings Zone

#### **Business**

Business - City Centre Zone

Business - Metropolitan Centre Zone

Business - Town Centre Zone

Business - Local Centre Zone

Business - Neighbourhood Centre Zone

Business - Mixed Use Zone

Business - General Business Zone

Business - Business Park Zone

Business - Heavy Industry Zone

Business - Light Industry Zone

## Open space

Open Space - Conservation Zone

Open Space - Informal Recreation Zone

Open Space - Sport and Active Recreation Zone

Open Space - Civic Spaces Zone

Open Space - Community Zone

Water [i]

**Precincts** 

#### Rural

Rural - Rural Production Zone

Rural - Mixed Rural Zone

Rural - Rural Coastal Zone

Rural - Rural Conservation Zone

Rural - Countryside Living Zone

Rural - Waitakere Foothills Zone

Rural - Waitakere Ranges Zone

## **Future Urban**

Future Urban Zone

Green Infrastructure Corridor (Operative in some Special Housing Areas)

## Infrastructure

Special Purpose Zone - Airports & Airfields

Cemetery

Quarry

Healthcare Facility & Hospital

Tertiary Education Māori Purpose

Major Recreation Facility

School

Strategic Transport Corridor Zone

## Coastal

Coastal - General Coastal Marine Zone [rcp]

Coastal - Marina Zone [rcp/dp]

Coastal - Mooring Zone [rcp]

Coastal - Minor Port Zone [rcp/dp]

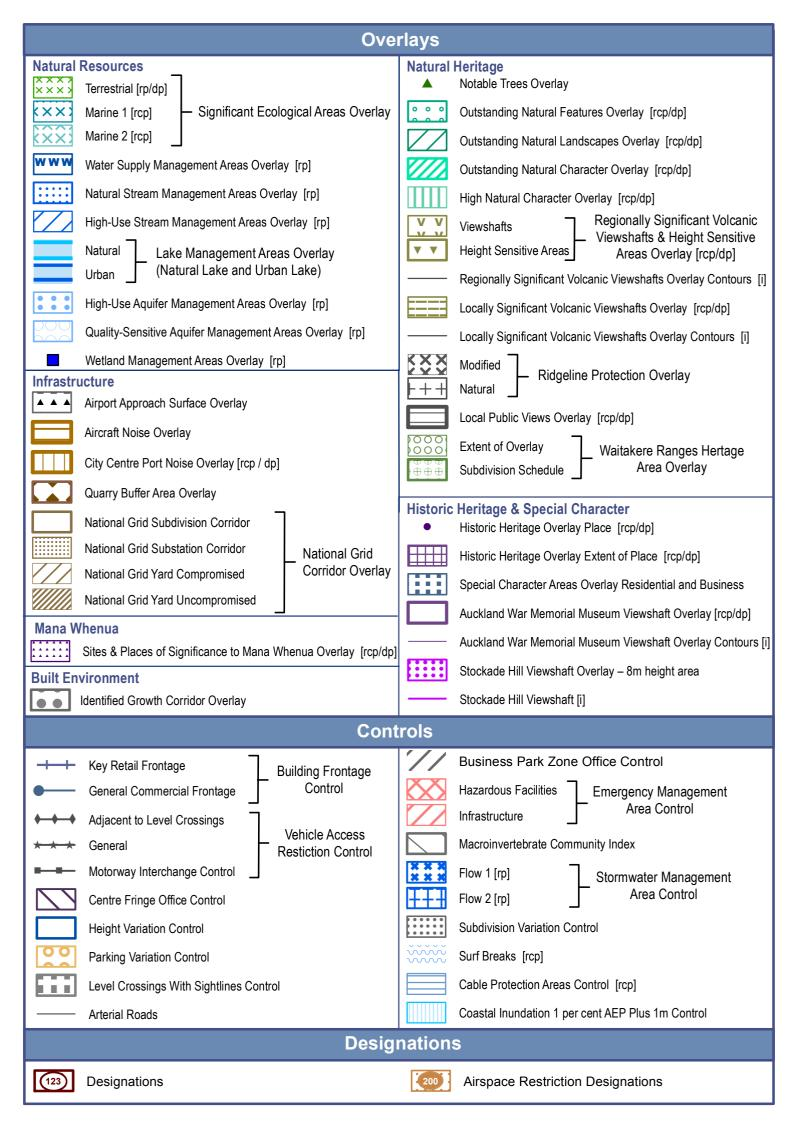
Coastal - Ferry Terminal Zone [rcp/dp]

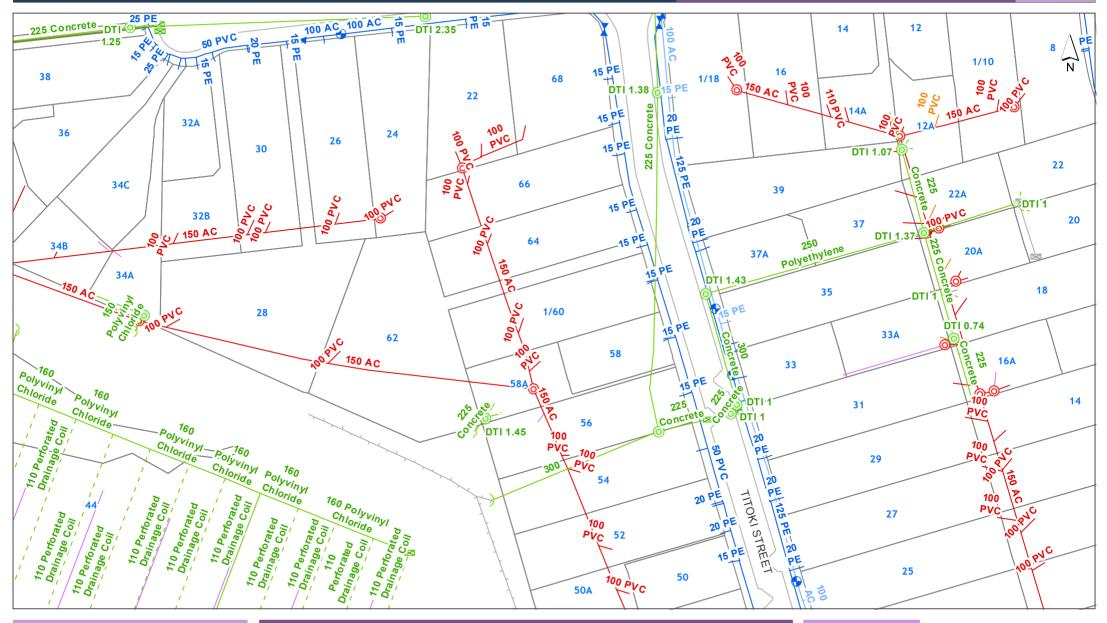
Coastal - Defence Zone [rcp]

Coastal - Coastal Transition Zone

- - - Rural Urban Boundary

---- Indicative Coastline [i]





This map/plan is illustrative only and all information should be independently verified on site before taking any action. Copyright Auckland Council. Land Parcel Boundary information from LINZ (Crown Copyright Reserved). Whilst due care has been taken, Auckland Council gives no warranty as to the accuracy and plan completeness of any information on this map/plan and accepts no lability for any error, omission or use of the information. Height datum: Auckland 1946.

**Underground Services** 

2/60 Titoki Street Te Atatu Peninsula





## **Stormwater**

Note: Unless otherwise specified in the text below, the *colour* of a Stormwater symbol is determined by the ownership or useage status, using the following colour scheme:

Overland Flowpath

Overland Flowpath

Forebay (Public)

Forebay (Private)

Treatment Facility

Treatment Facility

(Public)

(Private)

(Public)

(Private)

Planting

Bridge

Pump Station

Embankment

Viewing Platform

(Other Structure)

(Wall Structure)

**Erosion & Flood Control** 

**Erosion & Flood Control** 

Public. Private or Abandoned

- Treatment Device
- Septic Tank
- Septic Tank (Hi-Tech)
- Soakage System
- Inspection Chamber
- Manhole (Standard / Custom)
- Inlet & Outlet Structure
- ( Inlet & Outlet (No Structure)
- Catchpit
  - Spillway
  - Safety Benching
- Culvert / Tunnel
- Subsoil Drain
- Gravity Main

Rising Main

- ,
- ---- Connection
- Lined Channel
- Watercourse

## Water

Valve



Hydrant

- Fitting
- Other Watercare Point Asset

Other Watercare Linear
Asset

Local Pipe (Bulk)

Local Pipe (In Service)

Local Pipe (Abandoned)

Transmission Pipe (In Service)

Transmission Pipe (Out of Service)

Transmission Pipe (Proposed)

Pump Station

Reservoir

Other Structure (Local)

Chamber (Transmission)

Water Source (Transmission)

Other Watercare Structures and Areas

#### Wastewater

- Fitting
- Fitting (Non Watercare )

Manhole

Pipe (Non Watercare)

Local Pipe (Main / Service

Local Pipe (Abandoned)Local Pipe (Future)

\_\_\_\_\_ Transmission Pipe (In Service)

\_\_\_ Transmission Pipe (Out Of Service)

Transmission Pipe (Proposed)

Chamber

Structure (Non Watercare)

Pump Station

Wastewater Catchment

## Utilities

Transpower Site

110 kv - Electricity
Transmission

220 kv - Electricity
Transmission

400 kv - Electricity

Aviation Jet A1 Fuel Pipeline

Liquid Fuels Pipeline
[Marsden to Wiri]

Gas Transmission Pipeline

High-Pressure Gas Pipeline

Medium-Pressure Gas
Pipeline

Indicative Steel Mill Slurry
Pipeline

Indicative Steel Mill Water

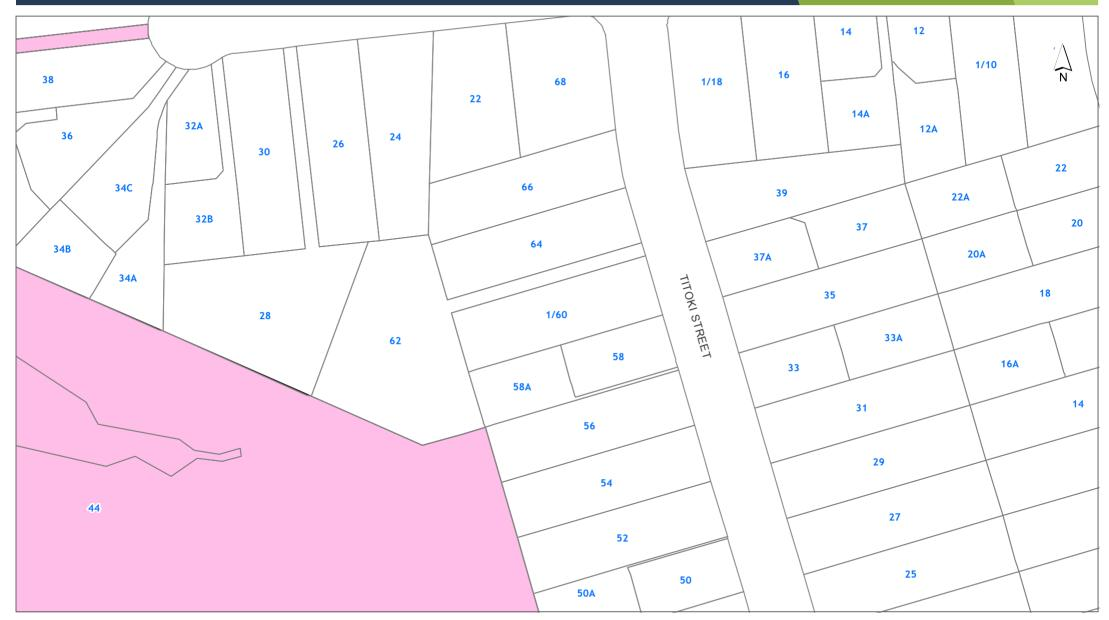
Pipeline

Fibre Optic Cable (ARTA)

Contour Interval

Legend updated: 15/08/2019





This map/plan is illustrative only and all information should be independently verified on site before taking any action. Copyright Au ckland Council. Land Parcel Boundary information from LINZ (Crown Copyright Reserved). Whilst due care has been taken, Auckland Council gives no warranty as to the accuracy and plan completeness of any information on this map/plan and accepts no liability for any error, omission or use of the information. Height datum: Auckland 1946.

Hazards

2/60 Titoki Street Te Atatu Peninsula





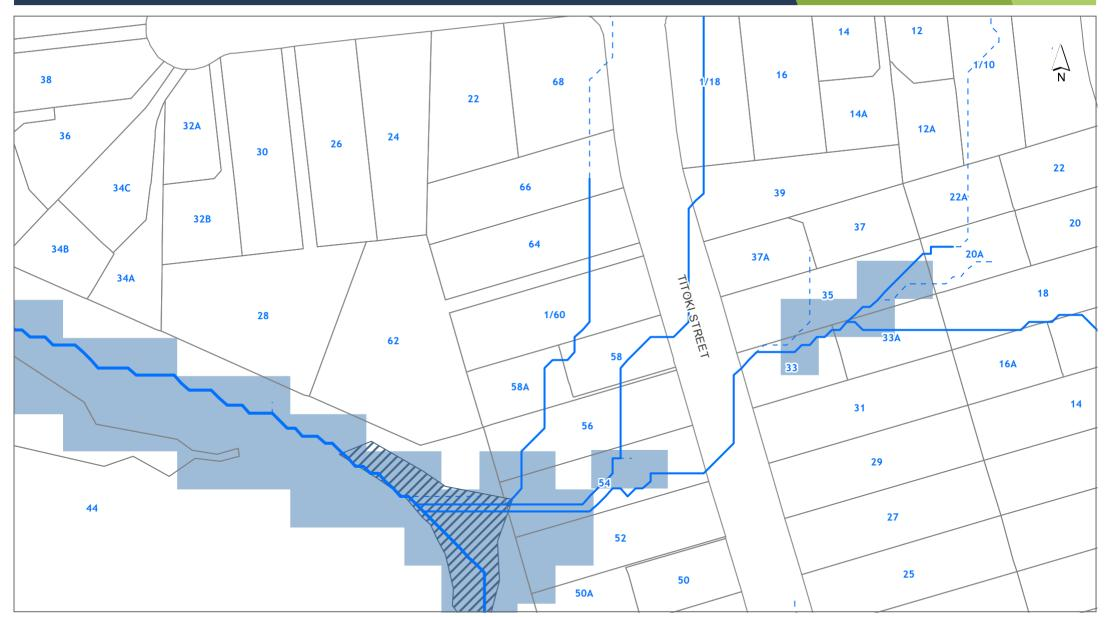


This map/plan is illustrative only and all in formation should be independently verified on site before taking any action. Copyright Auckland Council. Land Parcel Boundary information from LINZ (Crown Copyright Reserved). Whilst due care has been taken, Auckland Council gives no warranty as to the accuracy and plan completeness of any information on this map/plan and accepts no liability for any error, omission or use of the information. Height datum: Auckland 1946.

Natural Hazards - Coastal Inundation 2/60 Titoki Street Te Atatu Peninsula





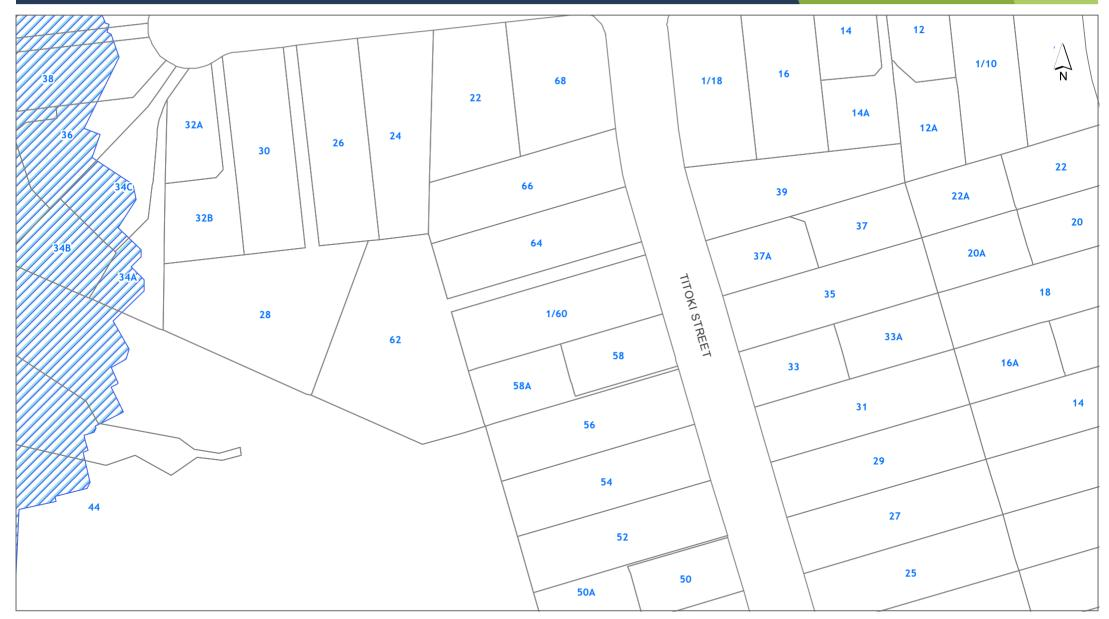


This map/plan is illustrative only and all information should be independently verified on site before taking any action. Copyright Au ckland Council. Land Parcel Boundary information from LINZ (Crown Copyright Reserved). Whilst due care has been taken, Auckland Council gives no warranty as to the accuracy and plan completeness of any information on this map/plan and accepts no liability for any error, omission or use of the information. Height datum: Auckland 1946.

Natural Hazards - Flooding 2/60 Titoki Street Te Atatu Peninsula







This map/plan is illustrative only and all information should be independently verified on site before taking any action. Copyright Au ckland Council. Land Parcel Boundary information from LINZ (Crown Copyright Reserved). Whilst due care has been taken, Auckland Council gives no warranty as to the accuracy and plan completeness of any information on this map/plan and accepts no liability for any error, omission or use of the information. Height datum: Auckland 1946.

Natural Hazards - Sea Spray 2/60 Titoki Street Te Atatu Peninsula







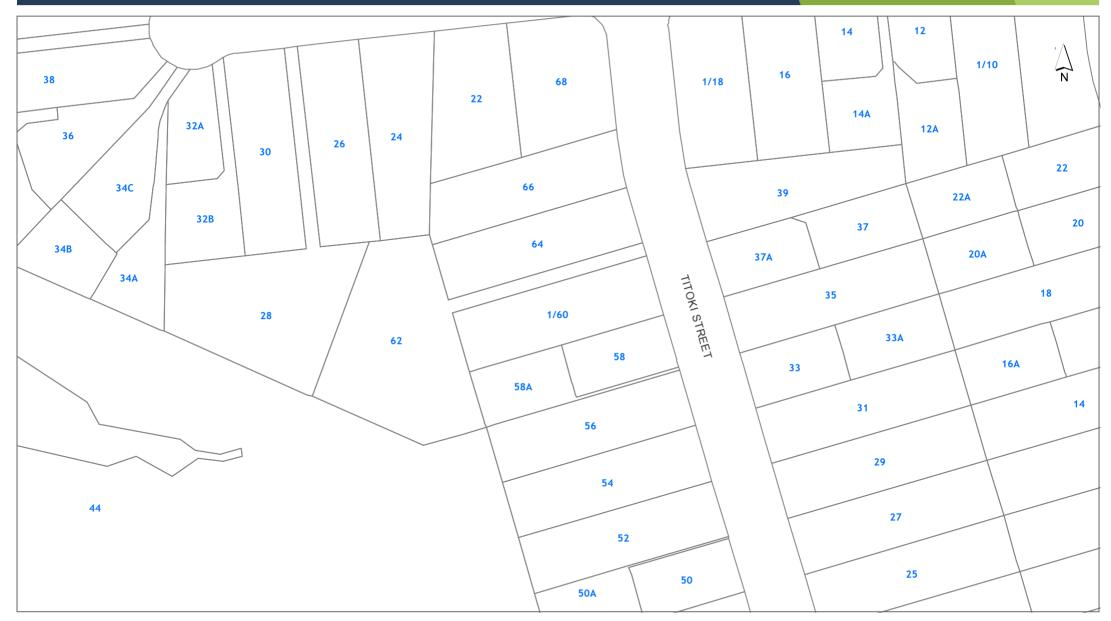
This map/plan is illustrative only and all in formation should be independently verified on site before taking any action. Copyright Auckland Council. Land Parcel Boundary information from LINZ (Crown Copyright Reserved). Whilst due care has been taken, Auckland Council gives no warranty as to the accuracy and plan completeness of any information on this map/plan and accepts no liability for any error, omission or use of the information. Height datum: Auckland 1946.

Natural Hazards - Volcanic Cones

2/60 Titoki Street Te Atatu Peninsula







This map/plan is illustrative only and all in formation should be independently verified on site before taking any action. Copyright Auckland Council. Land Parcel Boundary information from LINZ (Crown Copyright Reserved). Whilst due care has been taken, Auckland Council gives no warranty as to the accuracy and plan completeness of any information on this map/plan and accepts no liability for any error, omission or use of the information. Height datum: Auckland 1946.

Other

2/60 Titoki Street Te Atatu Peninsula





**Coastal Inundation** 

1% AEP

1% AEP plus 1m sea level rise

1% AEP plus 2m sea level rise

### **Hazards**

#### Soil Warning Area



Fill (Franklin District only)



Advisory (Franklin District only)



Contamination (Franklin District only)



Erosion (Franklin District only)



Hazardous Activities & Industries List (HAIL) (Franklin District only)



Inundation (Franklin District only)



Rainfall Event (Franklin District only)

Subsidence (Franklin District only)



Slippage (Franklin District only)



Slippage / Subsidence / Erosion etc (Auckland City and Papakura District only)



Uncertified Fill (Auckland City and Papakura District only)



Organic Soil (Auckland City and Papakura District only)



Filled / Weak Ground (Auckland City and Papakura Distrcit only)



Refuse Tips Site / Weak Area (Auckland City and Papakura District only)



Unstable / Suspected Ground (Auckland City and Papakura District only)



Allochthon Waitemata (Rodney District only)



Motatau Complex (Rodney District only)



Puriri Mudstone (Rodney District only)



Mahurangi Limestone (Rodney District only)



Mangakahia Complex (Rodney District only)



Hukerenui Mudstone (Rodney District only)



Whangai Formation (Rodney District only)



Tangihua Complex (Rodney District only)



within 150m of Northland Allochthon (Rodney District only)

#### **Hazards**

## Soil Warning Area continued



Soil D (Rodney District only)



within 150m of Soil D (Rodney District only)



Soil C (Rodney District only)



within 150m of Soil C (Rodney District only)



Soil B (Rodney District only)



within 150m of Soil B (Rodney District only)



Soil A (Rodney District only)



Gas Main Pipeline



Petroleum Pipeline



Closed Landfill (Auckland Council owned)



Closed Landfill (Privately owned)



Air Discharge (Franklin District only)



No Soakage (Franklin District only)



Indicative Steel Mill Slurry Line 20m Buffer (Franklin District only)



Indicative Steel Mill Water Line 20m Buffer (Franklin District only)

## **Natural Hazards**

#### Overland Flow Path



Catchment area 2000m<sup>2</sup> to 3999 m<sup>2</sup>



Catchment area 4000 m<sup>2</sup> to 3 Ha



Catchment area 3 Ha and above



1% AEP Flood Plain



Flood Prone Areas



Flood Sensitive Areas



Sea Spray



Volcanic Cones

## Other

#### **Cultural Heritage Index**

- Archaeological Site
- Hayward and Diamond
- Historic Botanical Site
- Historic Structure
- Maori Heritage Area
- Maritime Site
- Reported Historic Site

The information Council holds in relation to Special Land Features differs based on the area a property is located in. Those areas where information is held on a Special Land Feature is denoted in the legend above.

Legend updated: 12/06/2018

## WAITEMATA CITY COUNCIL

'AS BUILT' DRAINAGE PLAN

Drainage plans are necessary for all new work and extensions to drains, including septic tank effluent disposal systems. The plan is to be completed accurately to scale in ink, and must show clearly street boundary, property boundaries, outline of buildings as well as layout of ALL drains and inspection fittings.

Owner's Name: MRS ROBINSON

The scale of the 'As Built' Plan is to be 1:200. Please indicate on the 'As Built' plan if any other scale is used. Please refer to additional notes overleaf. Address of Property: (No.) 60/2 (Street) TITOKI ST HANLEE DRAINAGE CONTACTORS Drainlayer's Name: **ROAD BOUNDARY** 20m 10m IB 30m 40m 45m

For Office Use Only:-

Drainage Permit No.

Building Permit No. 02/96

Date inspected 26/7/88 Inspector William